It is recommended that you begin your tour at the historical marker to the right of the gates to Worcester Common at the corner of Franklin and Church streets



5. City Hall

The grand architecture of City Hall expresses Worcester's wealth and industrial success at the turn of the 20th century. Learn More: Isaiah Thomas

Learn More: Sen. George F. Hoar Statue



4. Front Street

This section of Front Street has played an active role in Worcester's business life since the 18th century. Learn More: Street Clock Learn More: Irish Monument



3. World War II Memorial

Honoring the military service of Worcester citizens who served in World War II, this monument is one of many war memorials on the Common. Learn More: Meeting House and

Railroad



2. Old Burying Ground

Among the tombstones of early citizens found here is that of Worcester's first permanent settler, Jonas Rice. Learn More: Bigelow Monument



Start Here

1. Worcester Common The site of Worcester's 18th century meeting house and burying ground, the Common has served many other public uses over time. Learn More: Cattle Shows

Street START Salem Square

11. Worcester Public Library Established in 1859, the Worcester Public Library was one of the nation's earliest public libraries; yet, its services and its 1998 facade are decidedly modern.

Main Street was home to successful shops and large department stores

6. Main Street



from the late-19th century through the mid-20th century. Learn More: Denholm's Department Store Learn More: Park Building

7. Franklin Street

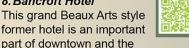


Early-20th-century development

to "distinguished." 8. Bancroft Hotel This grand Beaux Arts style

transformed this section of Franklin

Street from "unremarkable"



Common. Learn More: "Atmospheric" Capitol Theatre



9. Soldier's Monument This Civil War monument is the work of noted American sculptor Randolph Rogers, who also designed the Soldiers'

Monument at Gettysburg. Learn More: Urban Renewal: Rebuilding Downtown

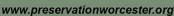
10. Notre Dame des Canadiens The Romanesque Revival church was demolished in 2018. It was located within the 22-acre lot of the City Square II project. The destruction of the structure and absence of development plans for the vacant lot leaves a gaping hole in Worcester's architectural landscape. Learn More: Burnside Fountain






Preservation Worcester 10 Cedar Street. Worcester, Massachusetts 01609 508-754-8760









THE TOUR

Worcester Common has played an active role in community life for almost 300 years. In the 18th and early 19th centuries, its meeting house was the seat of both town government and religion, while its green space served as a military training field and burying ground. Cattle shows on the Common were magnets for crowds in the 1800s. Today, *Out to Lunch* festivities, public events, and ice skating on the Oval make the Common a lively place.

Buildings and monuments on and around Worcester Common tell the story of the city's history from its establishment as a town in 1722 to the present. Follow the route of this tour and learn about Worcester and its people, its past and its present, and how government, religion, commerce, and community have shaped the heart of the city over time.

TOUR INSTRUCTIONS:

Around the Common is a self-guided tour. See the map in this brochure for the tour route. Sites along the route are listed on the map in numerical order – indicating the suggested tour route. To take an on-site tour, there are two tour options, a "smartphone" tour or a "device-free" tour.

Smartphone

For smartphone access to the audio version of the *Around the Common Tour*, download a free QR Code Reader App from the internet to your phone. Then, scan the QR tag on each historical marker and listen to the audio tour. Smartphone tours can also be taken by scanning the QR tags on the map on this brochure.

Device-Free

For a "device-free" tour, download the printable tour script and map from Preservation Worcester's website:

www.preservationworcester.org (Click on the link for the "Around the Common Tour." Download and print the map and tour script, which will serve as your guide.) The locations of tour sites shown on the downloadable/printable map (as on the map in this brochure) correspond to historical markers posted along the tour route.

Audio or Device-Free

(from the Preservation Worcester Website) To take an "off-site" audio tour from a computer, go to Preservation Worcester's website: www.preservationworcester.org, click on the link for the "Around the Common Tour," follow instructions, and begin your tour.

PRESERVATION WORCESTER

Preservation Worcester is a not-for-profit organization whose mission is to maintain for future generations the sites and structures that are significant to the culture, history, and architecture of the city, and encourage excellence in future design. Through advocacy, education, and action, the organization promotes the reuse of valuable architectural resources, encourages stewardship of our built environment, and instills community pride.

This program is administered by the Worcester Arts Council, for the Local Cultural Council – an agency supported by the Massachusetts Cultural Council, a state agency.



Tour researchers/authors: Tom Baker, Susan Ceccacci, Donald Chamberlayne, Joy Hennig, Marilyn Polito, Christopher Sawyer, Cynthia Shenette

Brochure design: J. P. Raymond Studios Smartphone accessibility designed by Dave Maki worcesterweb

Tour narration: Mark Veau Instructions narration: Susan Swanson

AROUND THE COMMON

A Downtown Walking Tour

